











- 1. Project Overview
- 2. Project Updates
- 3. Next Steps

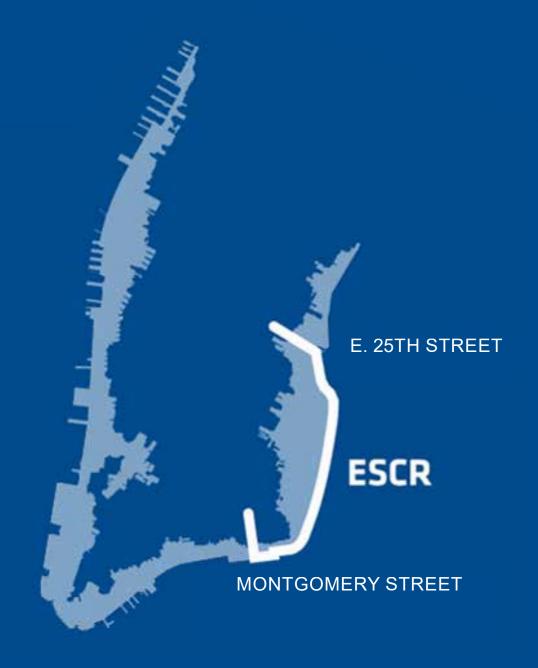
- 1. Project Overview
- 2. Project Updates
- 3. Next Steps



#### EAST SIDE COASTAL RESILIENCY

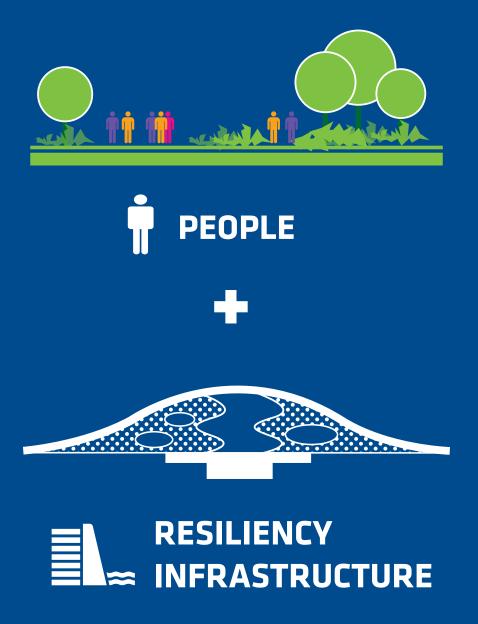
#### **Project Goals**

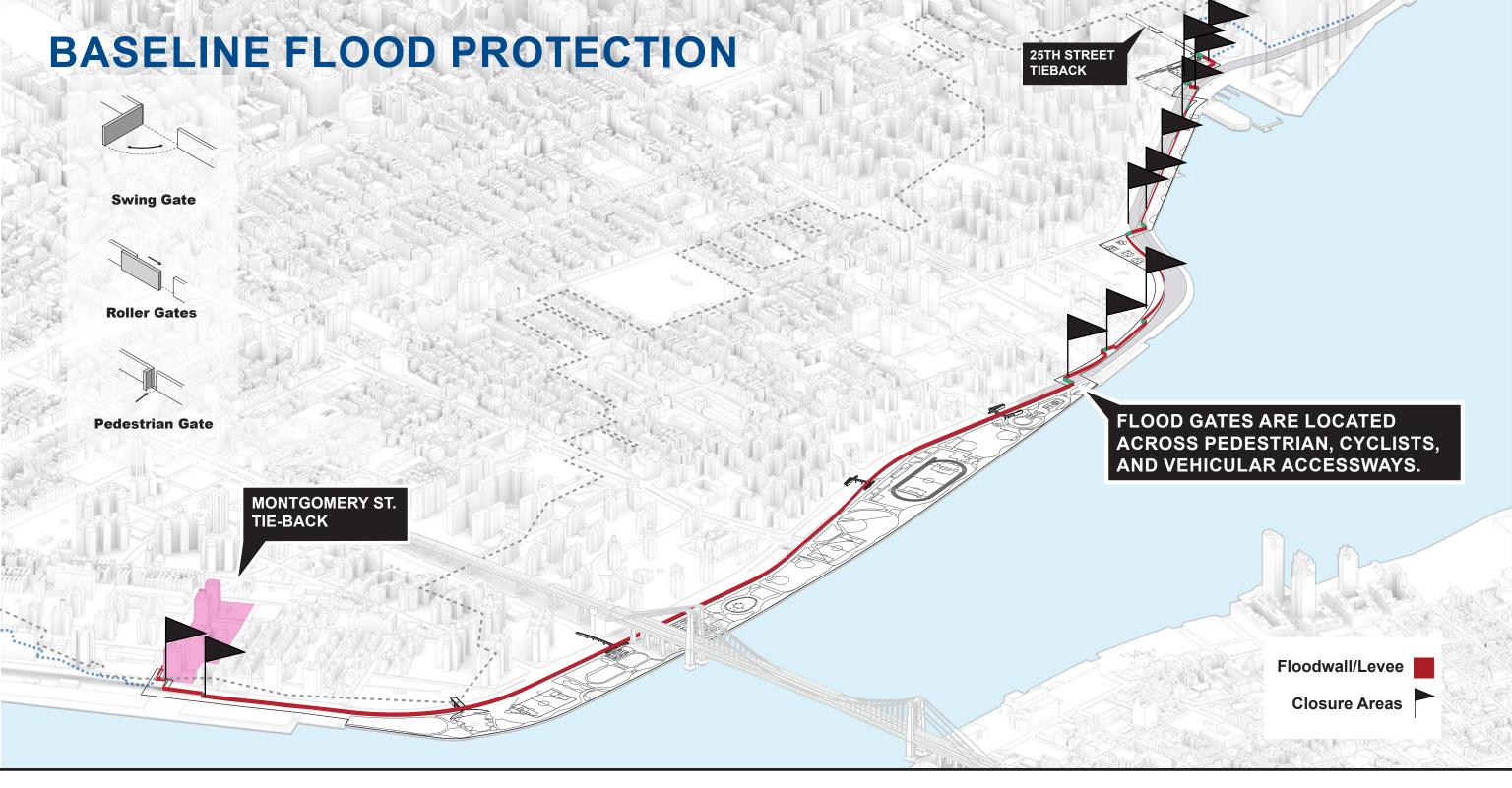
- Provide a reliable, integrated flood protection system;
   minimize use of closure structures and deployables
- Improve waterfront open spaces and access
- Respond quickly to the urgent need for increased flood protection and resiliency
- Achieve implementation milestones and project funding allocations as established by HUD

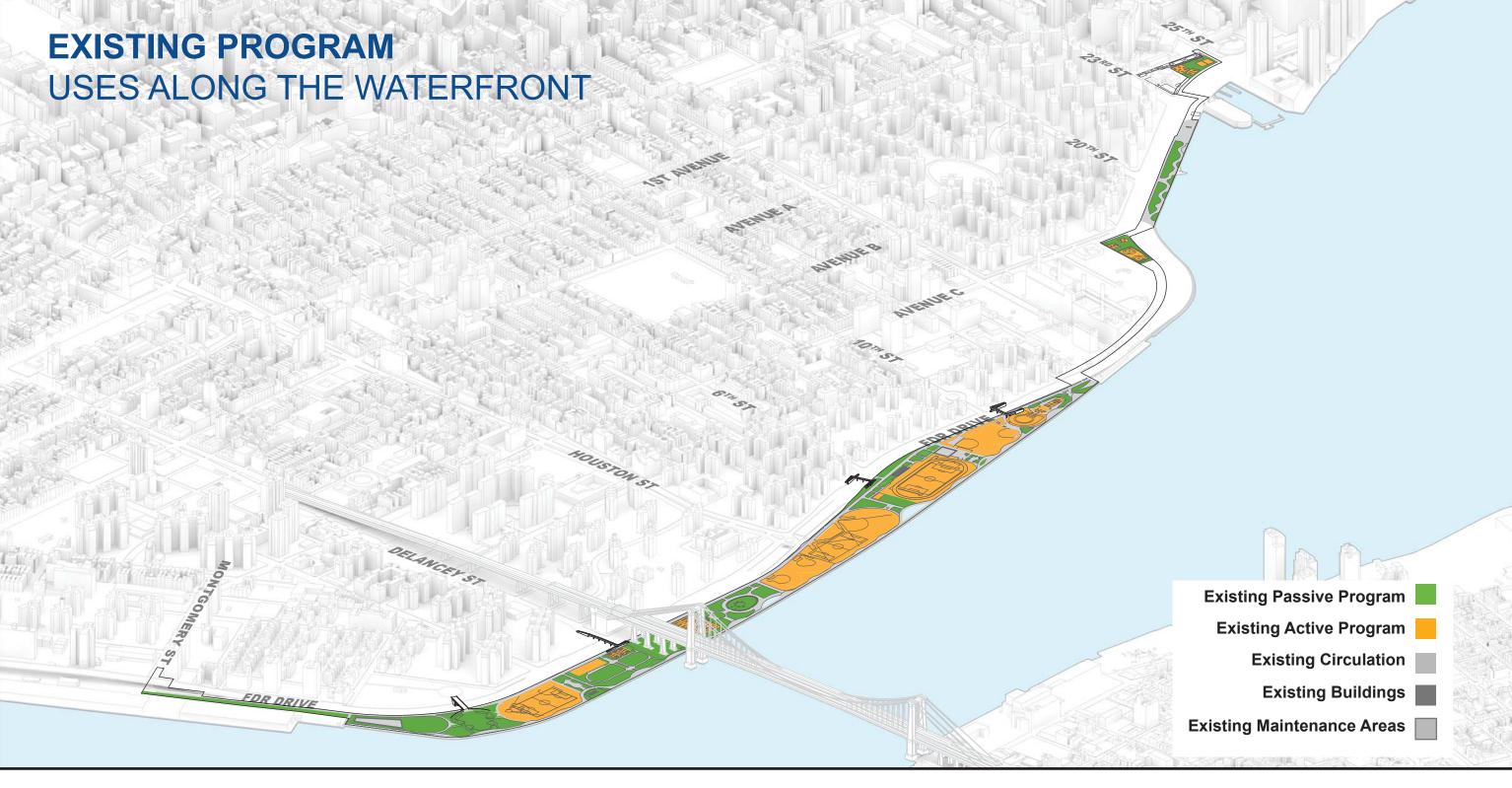


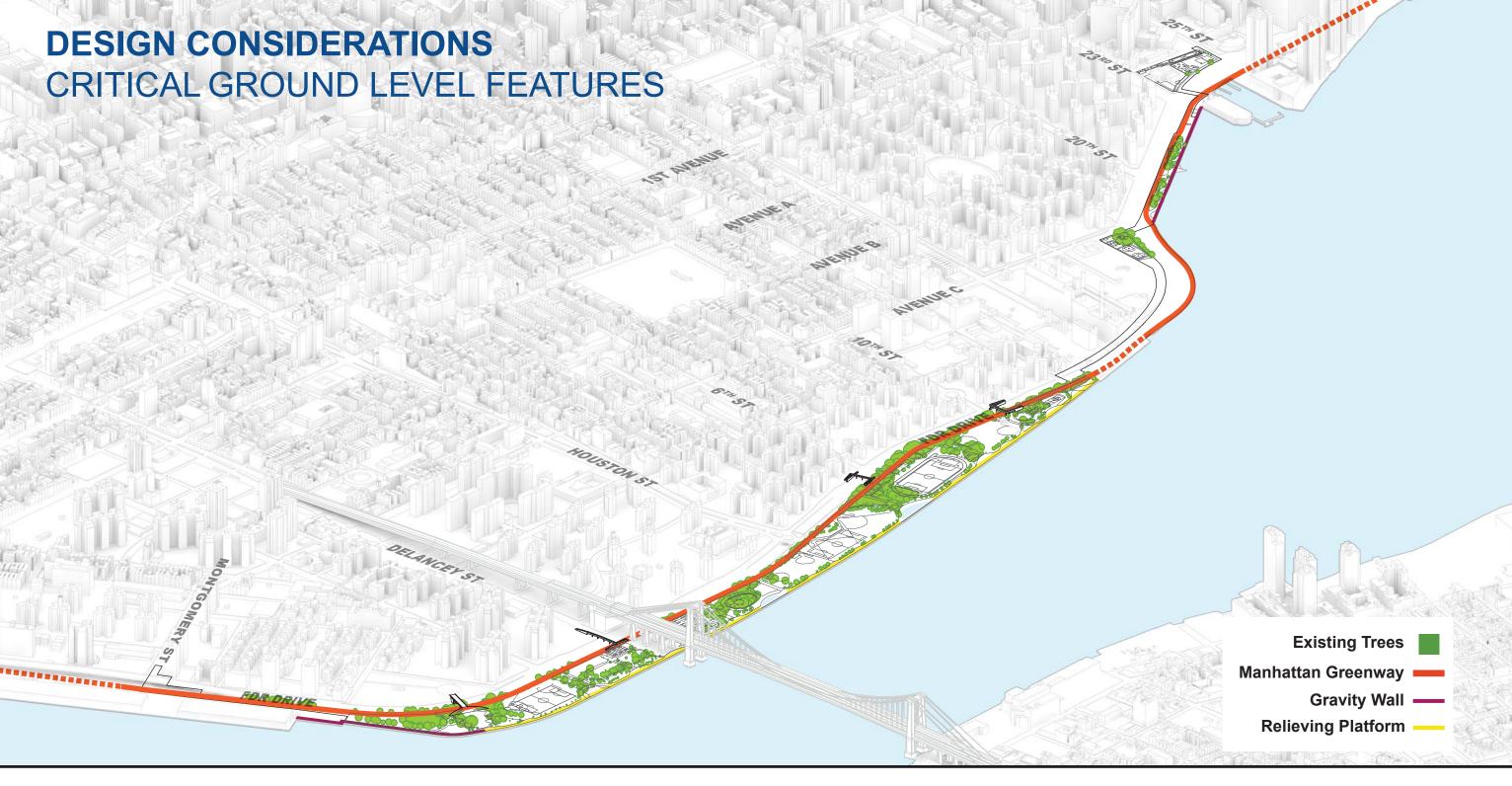
#### **EAST SIDE COASTAL RESILIENCY**

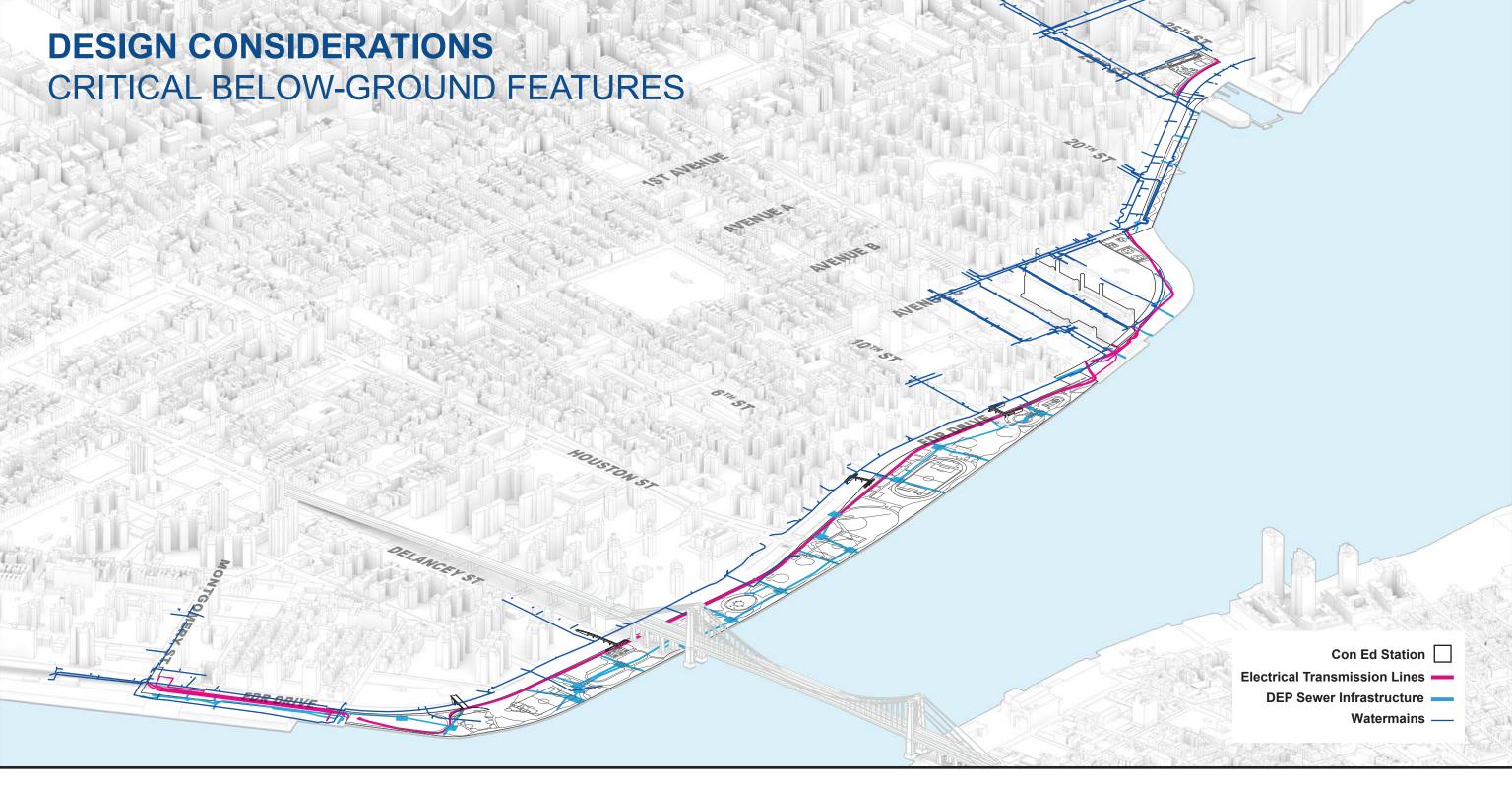
Project Approach: Designing Social Infrastructure

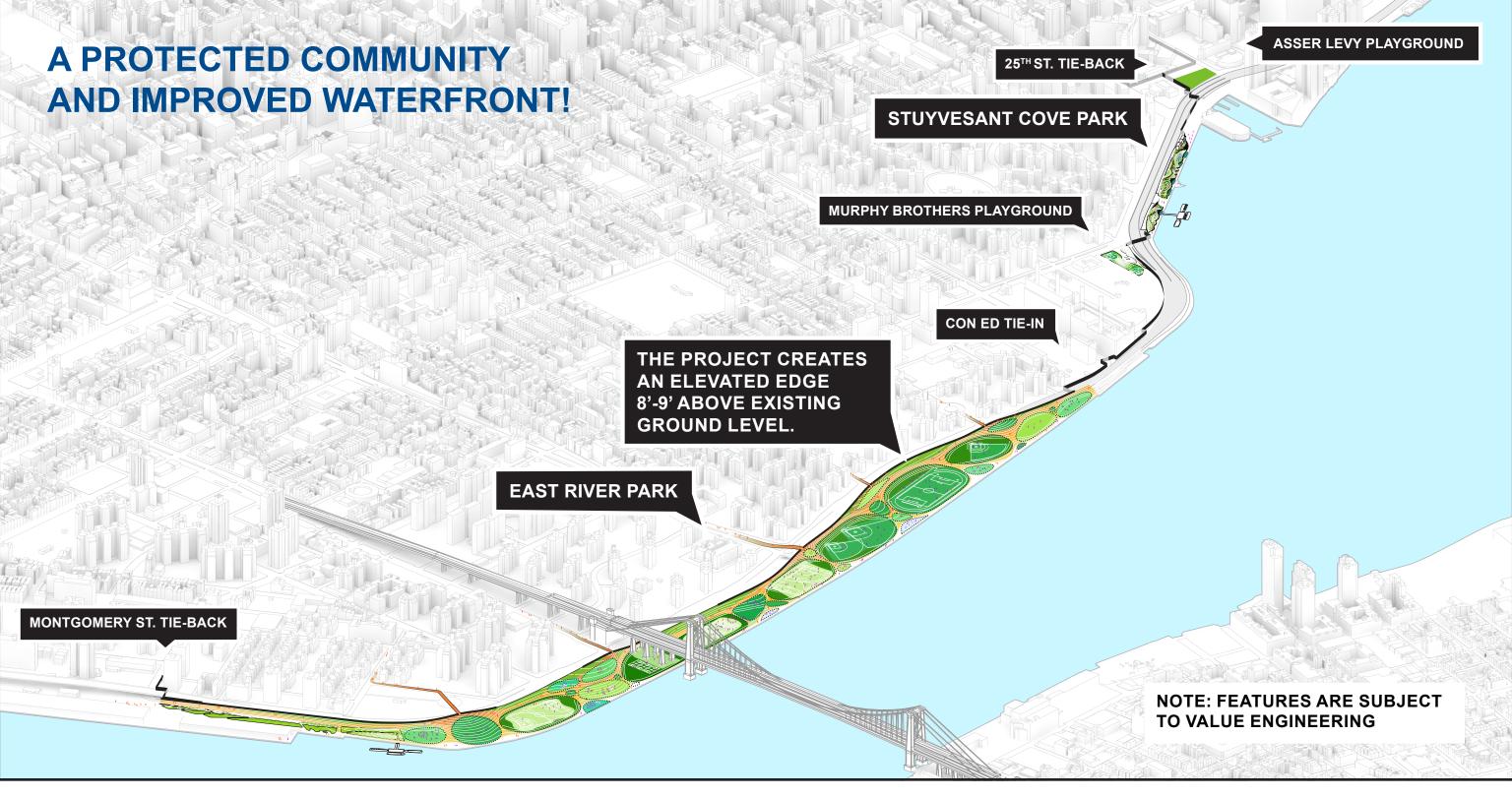






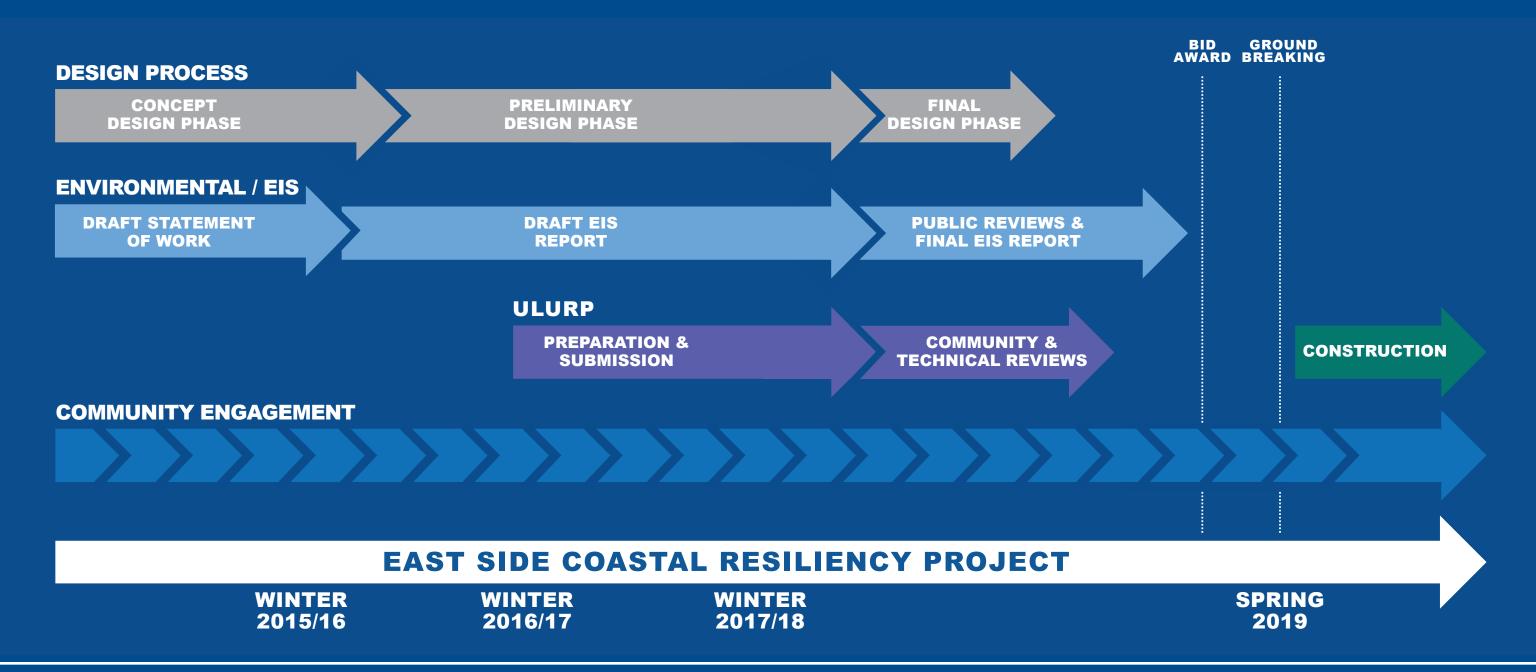






#### **ESCR NEXT STEPS**

#### **Current Project Schedule**



### 1. Project Overview

### 2. Project Updates

- Stakeholder Engagement
- On-going Coordination
- On-going Field Work
- Interior Drainage Analysis
- Action Plan Amendment Approved by HUD
- 3. Next Steps

#### Stakeholder Engagement

#### **25TH STREET TIE-BACK**



APRIL 25TH

JUNE 15<sup>TH</sup>

JUNE 28<sup>TH</sup>

MEETING

**FOLLOW-UP MEETING** 

SITE WALK

#### **MONTGOMERY ST TIE-BACK**



**SEPTEMBER 15<sup>TH</sup> (2016)** 

JANUARY 17<sup>TH</sup>

NOVEMBER 6<sup>TH</sup>

**BOARD MEETING** 

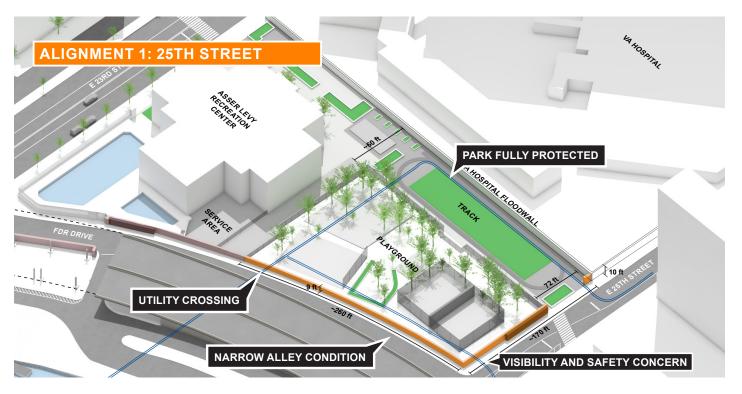
**BOARD MEETING** 

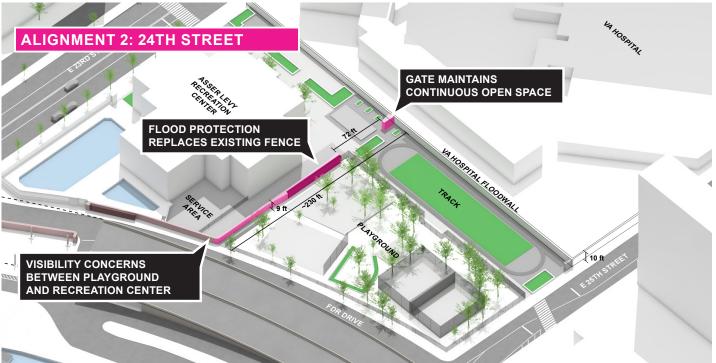
**BOARD MEETING** 

**NYC.GOV/ESCR WEBSITE FOR PUBLIC INPUT** 



Stakeholder Engagement: 24th/25th Street Alignment

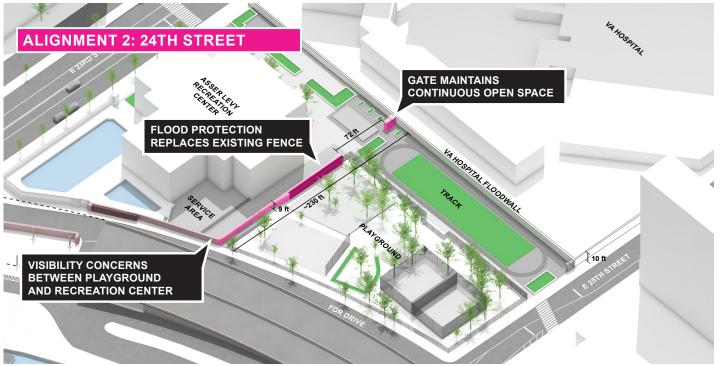




#### Stakeholder Engagement: 24th/25th Street Alignment



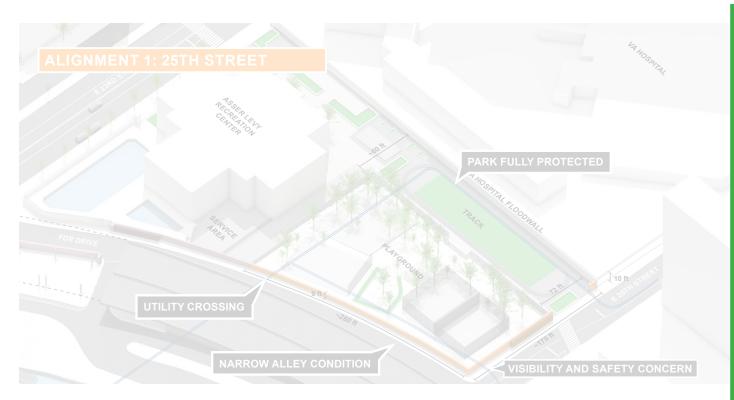
- ☑ Provides flood protection for playground and park
- **☑** Decreases park visibility from street (reduces safety and visual presence of park)
- **☑** Maintains visual connection between playground and Rec Center
- **☑** Greater limitations on future flexibility of site (tree plantings, park design)
- **☑** Greater limitations on future of E 25th St. (pedestrian experience, adjacent sites)
- **区** Longer duration of high intensity construction disturbance
- **☑** More expensive (approx. \$7.5 million difference)
- ☑ Increases operations and maintenance burden (graffiti/vandalism, drainage)



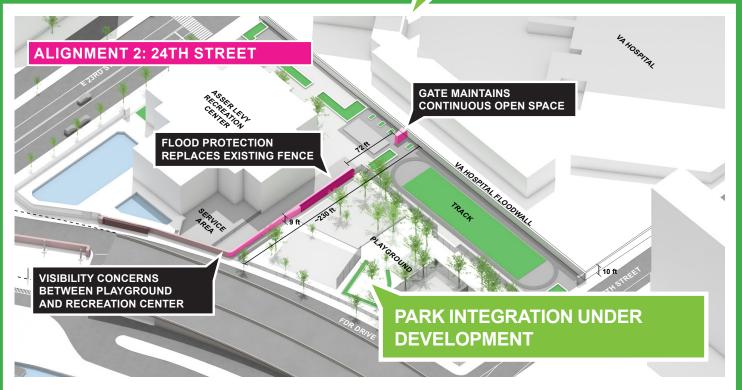
- ☑ Flood protection for recreation center and swimming pools only
- **☑** Maintains park visibility from street (promotes safety and visual presence of park)
- **☒** Decreases visual connection between playground and Rec Center
- **☑** More flexibility for site (tree plantings, park design)
- **☑** More flexibility for E 25<sup>th</sup> St. (pedestrian experience, adjacent sites)
- **☑** Shorter duration of high intensity construction disturbance
- **☑** Less expensive (approx. \$7.5 million difference)
- **☑** Decreases operations and maintenance burden (graffiti/vandalism, drainage)



#### Stakeholder Engagement: 24th/25th Street Alignment



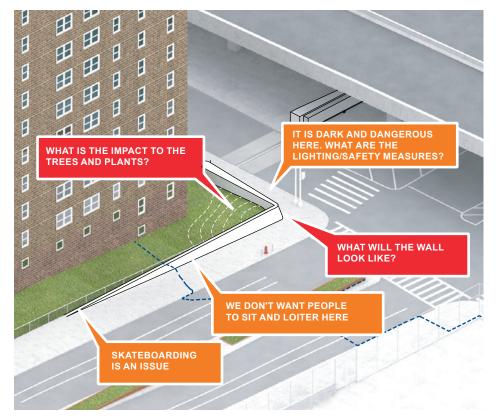
- ☑ Provides flood protection for playground and park
- **☑** Decreases park visibility from street (reduces safety and visual presence of park)
- ☑ Maintains visual connection between playground and Rec Center
- **☑** Greater limitations on future flexibility of site (tree plantings, park design)
- **☑** Greater limitations on future of E 25th St. (pedestrian experience, adjacent sites)
- **■** Longer duration of high intensity construction disturbance
- **№** More expensive (approx. \$7.5 million difference)
- **☑** Increases operations and maintenance burden (graffiti/vandalism, drainage)

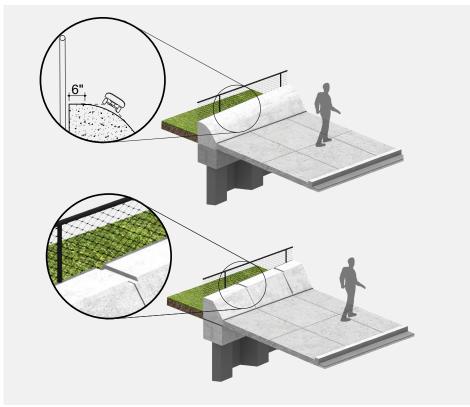


- **区** Flood protection for recreation center and swimming pools only
- **☑** Maintains park visibility from street (promotes safety and visual presence of park)
- **☒** Decreases visual connection between playground and Rec Center
- **☑** More flexibility for site (tree plantings, park design)
- **☑** More flexibility for E 25<sup>th</sup> St. (pedestrian experience, adjacent sites)
- **☑** Shorter duration of high intensity construction disturbance
- **☑** Less expensive (approx. \$7.5 million difference)
- **☑** Decreases operations and maintenance burden (graffiti/vandalism, drainage)



#### Stakeholder Engagement: Montgomery Street Tie-Back







#### **ADDRESSED CONCERNS**

- Corner visibility
- Skateboarding and loitering
- Impact on trees and plants

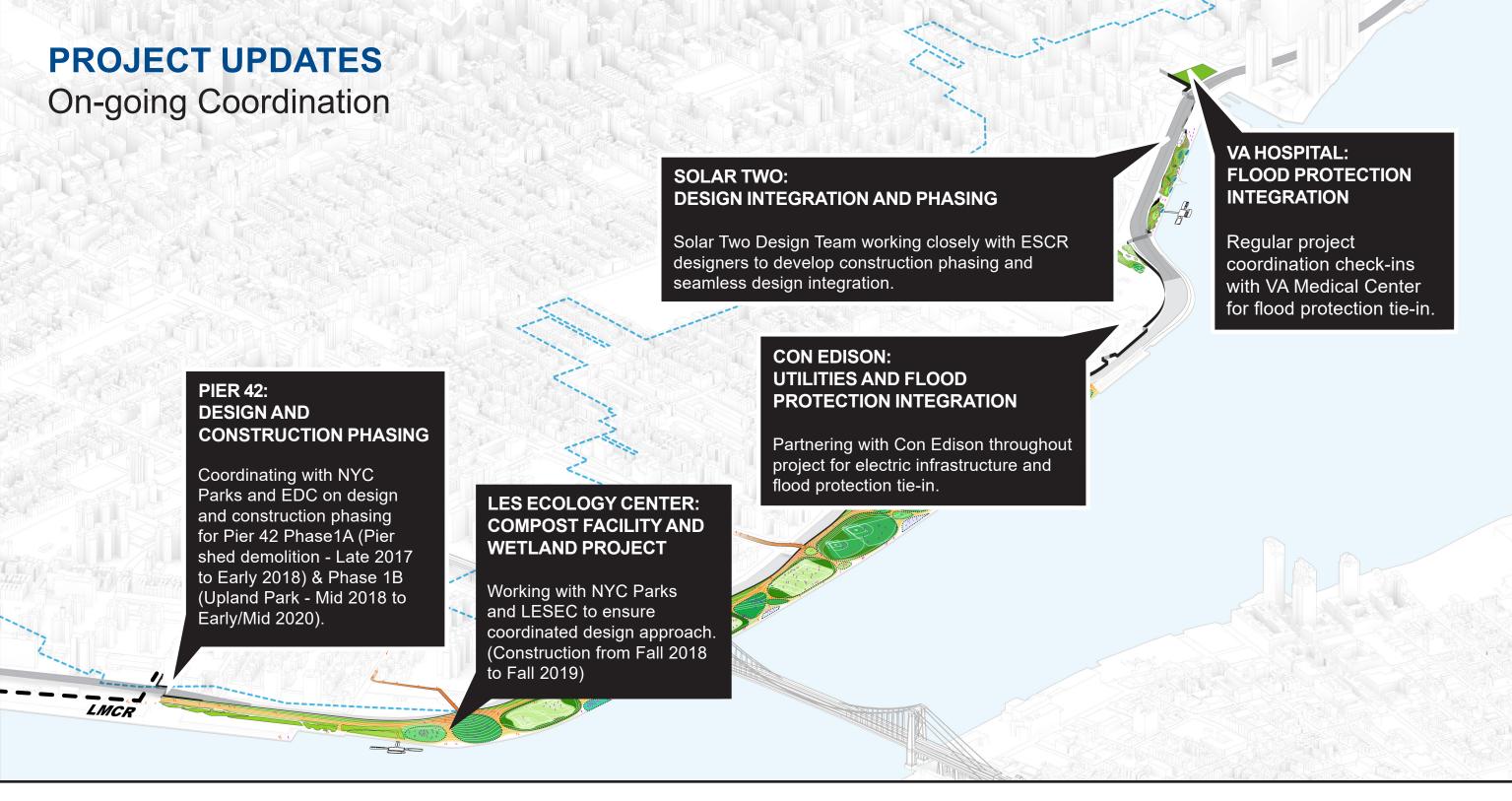
#### **DISCUSSED IDEAS**

- Wall design, lighting + safety
- Landscape design opportunities

#### **ON-GOING CONVERSATION**

- Wall finish & street lighting design
- Landscape design workshop early next year





#### On-going Field Work

- Geotechnical borings: Investigating subsurface conditions to refine design and costs
  - Flood protection foundations
  - Pedestrian bridges foundations
  - Sewer & drainage infrastructure
  - FDR Drive

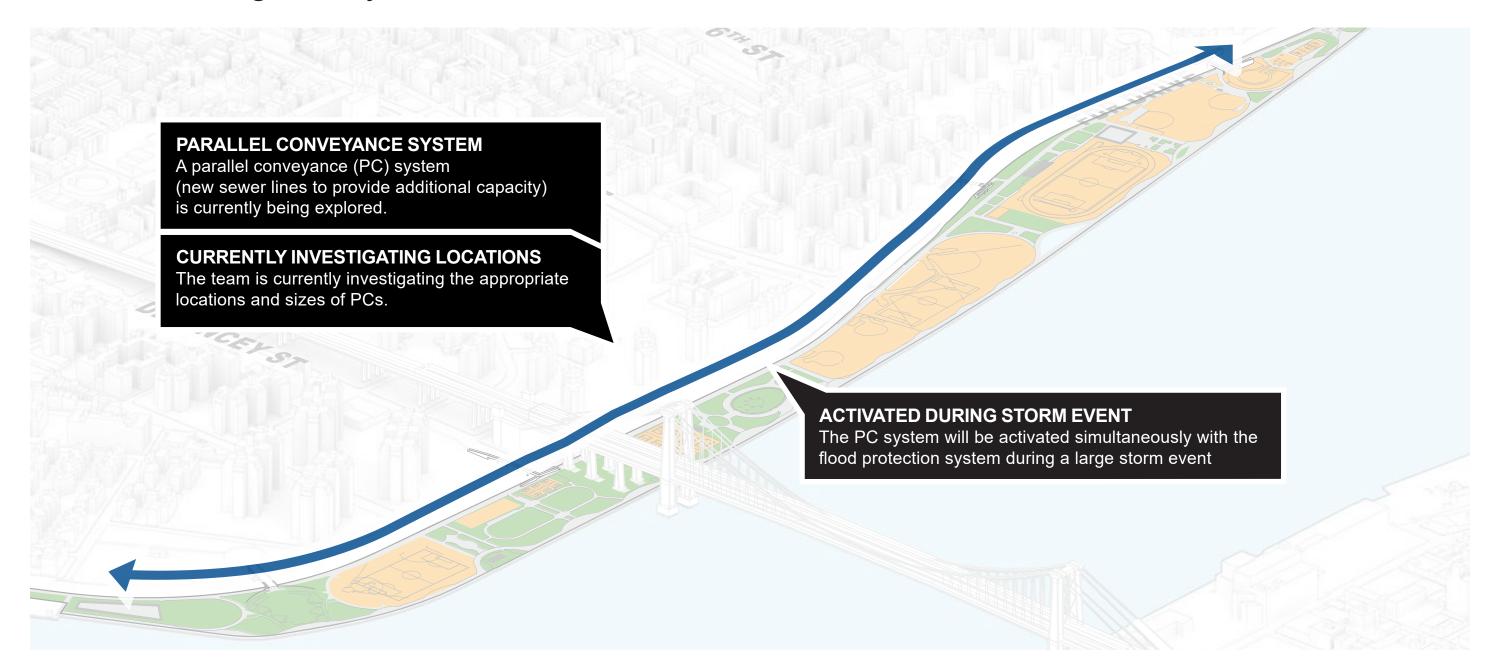




#### Interior Drainage Analysis



#### **Interior Drainage Analysis**



#### Action Plan Amendment approved by HUD

- Published online March 24th, 2017
- Received public comments (oral and written)
- City responded to comments and submitted to HUD on May 12, 2017
- HUD approved Action Plan Amendment on July 14, 2017

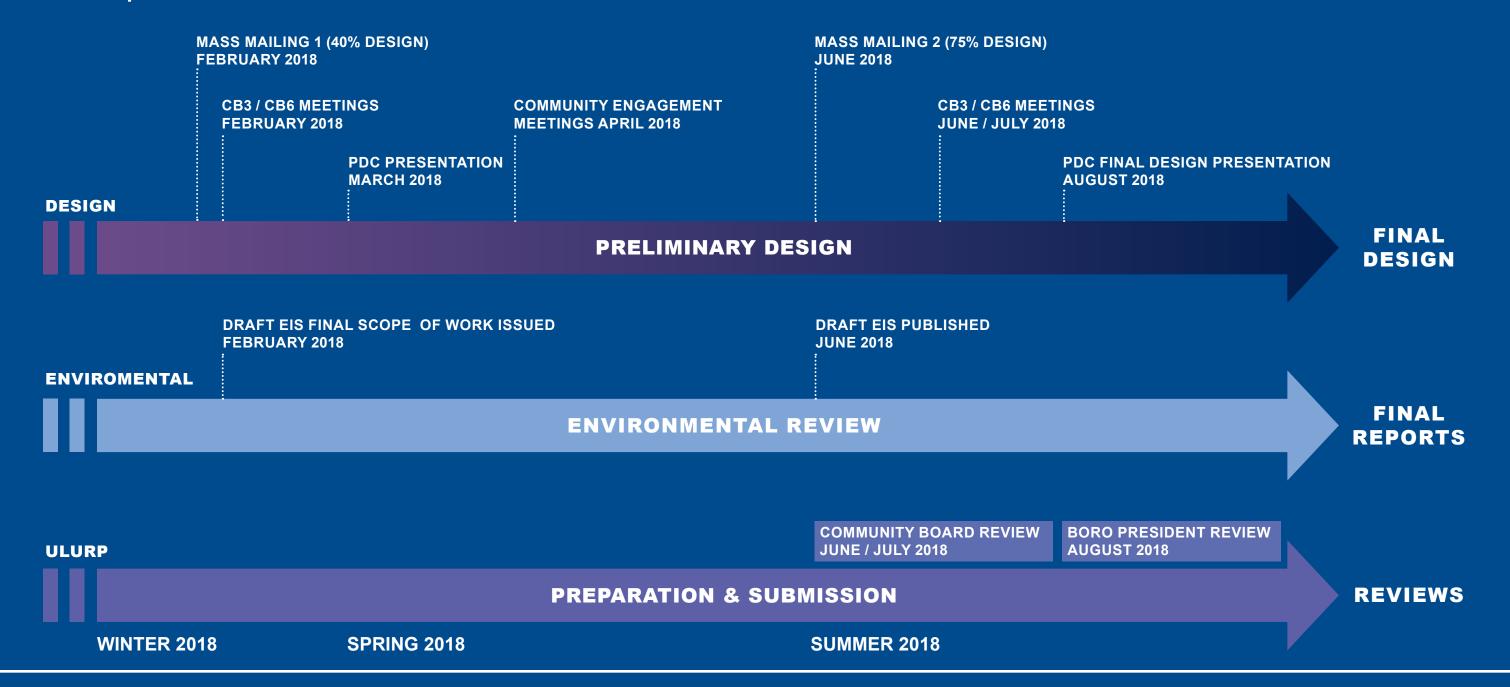
Substantial Action Plan Amendment, including responses to comments, is available online: <a href="http://www.nyc.gov/html/cdbg/downloads/pdf/">http://www.nyc.gov/html/cdbg/downloads/pdf/</a>
<a href="http://www.nyc.gov/html/cdbg/downloads/pdf/">ActionPlan\_BCA\_Compiled.pdf</a>



- 1. Project Overview
- 2. Project Updates
- 3. Next Steps

#### **ESCR NEXT STEPS**

#### Anticipated 2018 Schedule



#### **ESCR NEXT STEPS**

#### Anticipated 2018-2019 Schedule





# Visit Us! www.nyc.gov/escr

E-Mail: nycresiliency@cityhall.nyc.gov Twitter: @NYClimate